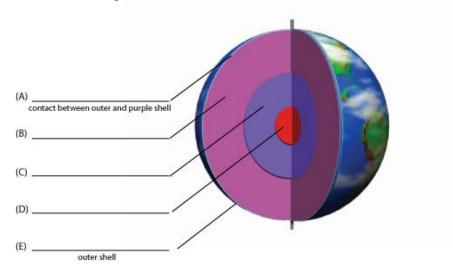
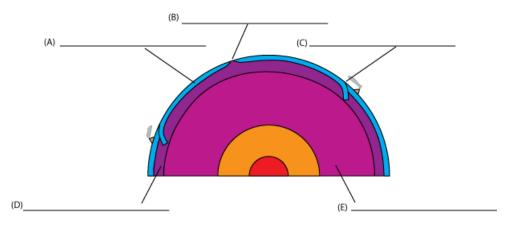
## Plate Tectonics – Practice Questions and Answers Revised August 2007

1. Please fill in the missing labels.



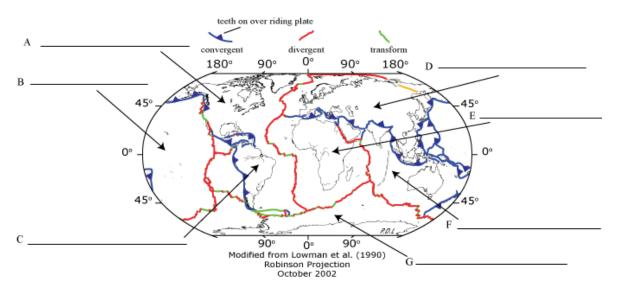
2. Please fill in the missing labels.



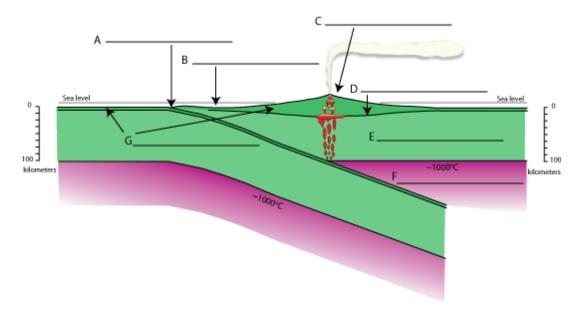
- 3. How many large plates form the outer shell of the earth?
- 4. What lies directly beneath the crust?
- 5. The upper mantle and crust make up what major tectonic feature of our planet?
- 6. What lies directly beneath the lithosphere and is around 200 km thick?
- 7. Continental crust is \_\_\_\_\_ than oceanic crust.

- 8. Oceanic crust is on average how thick?
- 9. A common rock type found within continental crust is called \_\_\_\_\_\_.
- 10. A common rock type found within oceanic crust is called \_\_\_\_\_\_.
- 11. According to plate-tectonic theory where is new oceanic crust being formed?
- 12. Where are melts most likely to be produced by the adiabatic rise of mantle?
- 13. The San Andreas fault is a classical \_\_\_\_\_ boundary.
- 14. The East Pacific Rise and the Mid-Atlantic Ridge represent \_\_\_\_\_\_ boundaries.
- 15. What is subduction.
- 16. What is the likely cause of melting of mantle material along convergent margins?
- 17. The inner core is composed of \_\_\_\_\_ and \_\_\_\_\_.
- 18. What state is the inner core likely in?
- 19. The outer core is \_\_\_\_\_ dense than the mantle.
- 20. Most of the volume of our planet is composed of \_\_\_\_\_.
- 21. The Mohorovicic discontinuity separates the \_\_\_\_\_ from the \_\_\_\_\_.
- 22. What produces the Earth's magnetic field?
- 23. The asthenosphere is composed of \_\_\_\_\_ mantle.
- 24. New lithosphere is produced at \_\_\_\_\_\_.
- 25. Lithosphere is destroyed at \_\_\_\_\_\_.
- 26. The mesosphere underlies the \_\_\_\_\_\_.
- 27. Please list the seven major lithospheric plates of our planet.
- 28. The trailing edge of the South American plate lies where?
- 29. Silicate liquids that exist beneath the surface of the Earth are called \_\_\_\_\_.
- 30. Silicate liquids that have flowed out onto the Earth's surface or seabed are called \_\_\_\_\_\_.

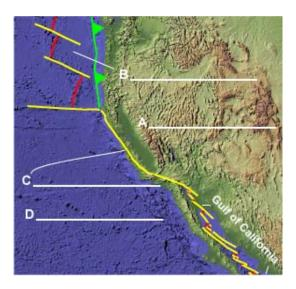
- 32. Mt Shasta and Lassen formed in what kind of tectonic setting?
- 33. Beneath arcs at what depth does melting likely occur as a result of dehydration reactions?
- 34. What are the four driving forces behind plate motion?
- 35. Forearc basins occur between \_\_\_\_\_\_ and \_\_\_\_\_
- 36. What kinds of plate boundaries are found in California?
- 37. Which of the seven major lithospheric plates consists mostly of oceanic lithosphere?
- 38. The San Andreas fault separates the \_\_\_\_\_ plate from the \_\_\_\_\_ plate.
- 39. Where is the Juan de Fuca plate?
- 40. Where is the Pacific plate?
- 41. On the following map please identify the 7 major lithospheric plates pointed to by the labels A, B, C, D, E, F, and G.



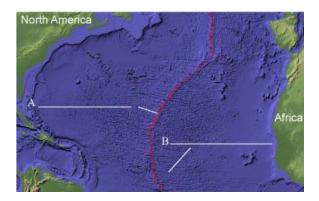
42. On the following illustration please identify the major components of a convergent margin pointed to by the labels A, B, C, D, E, F, and G.



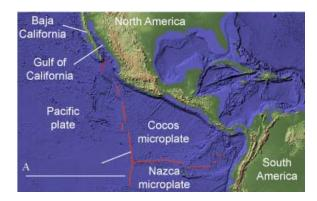
43. On the following illustration please identify the major tectonic components of the western North American margin labeled (A), (B), (C), and (D).



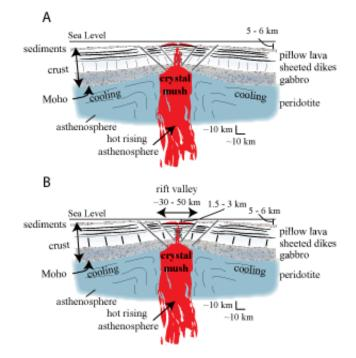
44. On the following illustration please identify the features pointed to by labels A and B.



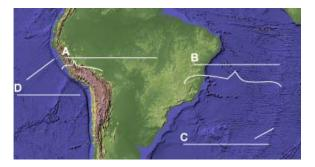
45. On the following illustration please identify the feature labeled A.



46. Which of the following, A or B, is representative of a fast-spreading center?



- 47. As plates move around on the globe they often times collide with each other. Examples include arc-arc and arc-continent collisions. At least twice in the distant pass, all of the continents on planet Earth assembled into a supercontinent. The earliest supercontinent formed about 1.1 b.y. to 750 m.y. ago, and the latest formed about 248 m.y. ago. What were the names of the former and latter supercontinents?
- 48. Please identify the features pointed to by the labels A, B, C, and D. What continent lies in the middle of the image? What oceans lie to the west and east of this continent?



49. The expanding Earth hypothesis was first formulated in the 1950s by S. Warren Carey, an Australian geologist. Though Professor Carey recognized sea floor spreading and the idea that the continents had once been assembled into the supercontinent of Pangaea, he did not recognize an important element of the modern day plate tectonic paradigm. What was that element and how does it weaken the expanding Earth hypothesis?

## Answers

1.

- (A) Moho
- (B) Mantle
- (C)Outer core
- (D) Inner core
- (E) Crust

2.

- (A) Lithosphere
- (B) Mid-ocean ridge or divergent margin
- (C) Trench or convergent margin
- (D) Asthenosphere
- (E) Mesosphere

## 3. 7

- 4. mantle
- 5. lithosphere
- 6. asthenosphere
- 7. thicker
- 8. 7 km
- 9. granodiorite or granite
- 10. basalt
- 11. mid-oceanic ridges or divergent margins
- 12. mid-oceanic ridges and hot spots
- 13. transform
- 14. divergent
- 15. Subduction is when one lithospheric plate descends beneath another.
- 16. As the subducted slab descends to about 100 km water and other volatiles are driven off. The water and volatiles move into the mantle of the over riding plate, effectively lowering its melting temperature.
- 17. iron, nickel
- 18. It is either a solid or a very viscous liquid
- 19. more
- 20. mantle
- 21. mantle, crust
- 22. The motion of the fluid outer core produces the Earth's magnetic field
- 23. partially melted
- 24. mid-ocean ridges or divergent margins
- 25. convergent margins
- 26. asthenosphere
- 27. North American, South American, African, Eurasian, Indian-Australian, Antarctic, Pacific
- 28. Extends from the east coast of the South American continent to the Mid-Atlantic Ridge
- 29. magma
- 30. lava

- 31. volcanic arcs
- 32. volcanic arc setting associated with a convergent margin.
- 33. About 100 km
- 34. convection, gravitational sliding, slab pull, ridge push
- 35. subduction complexes, magmatic arcs
- 36. divergent, transform, and convergent
- 37. Pacific
- 38. Pacific, North American
- 39. The Juan de Fuca plate lies offshore of northern California, Oregon, Washington.
- 40. The Pacific plate underlies the Pacific Ocean

41.

- (A) North American
- (B) Pacific
- (C) South American
- (D) Eurasian
- (E) African
- (F) Indian-Australian
- (G) Antarctic
- 42.
  - (A) Trench
  - (B) Forearc basin
  - (C) Volcanic arc
  - (D) Moho
  - (E) Mantle
  - (F) Asthenosphere
  - (G) crust

43.

- (A) North American plate
- (B) Juan de Fuca microplate
- (C) San Andreas fault
- (D) Pacific plate

44.

- (A) Mid-Atlantic Ridge
- (B) Transform fault

45.

(A) East Pacific Rise

- 46. Fast spreading centers typically do not develop a rift valley A is therefore an example of a fast spreading center
- 47. Rodinia and Pangaea

48.46.

- (A) Leading edge
- (B) Trailing edge
- (C) Mid-Atlantic Ridge

(D) Trench

The continent is South America. The Pacific Ocean lies along its western margin while it is bordered to the east by the Atlantic Ocean

49. Subduction – an idea that is central to the notion that newly created lithosphere at midocean ridges is destroyed along converging margins; hence, if over the time frame of millions of years the rate of production of new lithosphere is balanced by its rate of destruction, then the Earth must maintain a constant size.